

A.1.0 - 1B2P		
	Actual Area (m2)	Required Area
Bathroom	4.2 m ²	
Bedroom 1	12.0 m²	11.4
Circulation	2.5 m ²	
Living/Kitchen	25.0 m ²	23
Storage	4.1 m ²	3
Gross Area	50 m ²	45

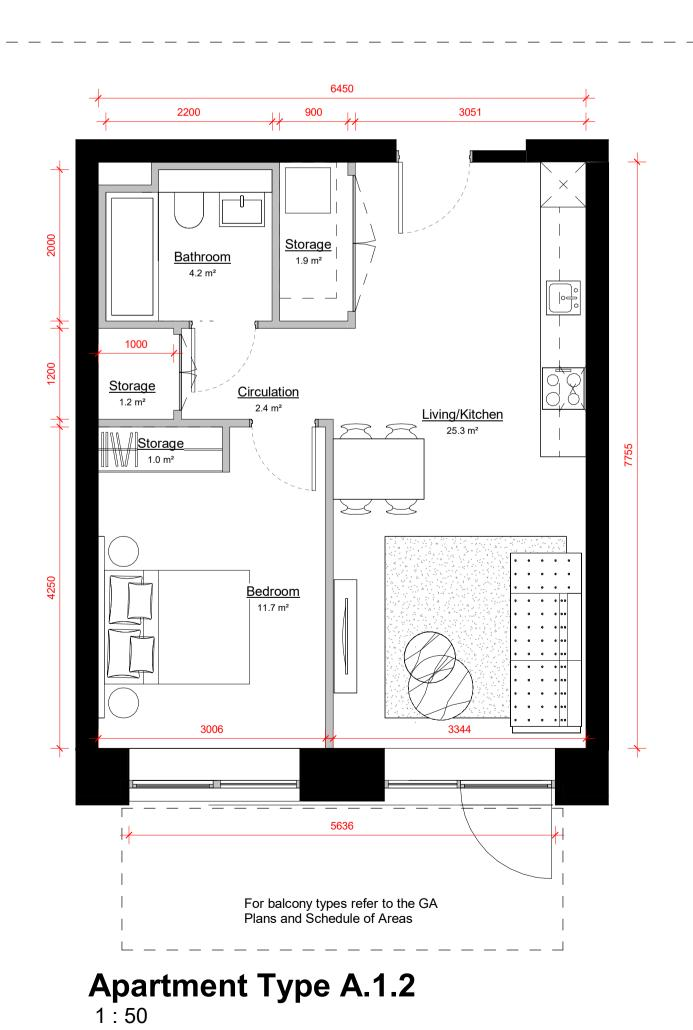
<u>Storage</u> <u>Circulation</u> Living/Kitchen <u>Bedroom</u>

<u>Bathroom</u>

<u>Storage</u>

A.1.1 - 1B2P				
	Actual Area (m2)	Required Area		
Bathroom	4.2 m ²			
Bedroom	11.7 m²	11.4		
Circulation	2.4 m²			
Living/Kitchen	23.6 m²	23		
Storage	4.1 m²	3		
Gross Area	49 m²	45		

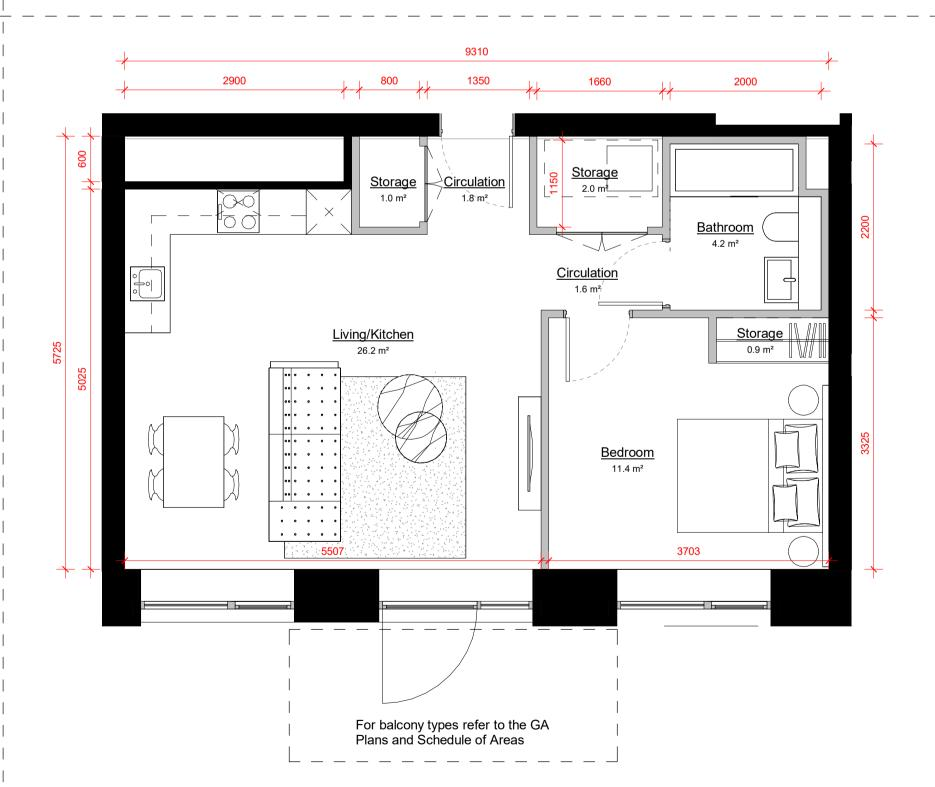
Apartment Type A.1.0



	A.1.2 - 1B2P		
	Actual Area (m2)	Required Area	
Bathroom	4.2 m²		
Bedroom	11.7 m²	11.4	
Circulation	2.4 m²		
Living/Kitchen	25.3 m²	23	
Storage	4.1 m²	3	
Gross Area	50 m²	45	

	A.1.2 - 1B2P	
	Actual Area (m2)	Required Area
Bathroom	4.2 m²	
Bedroom	11.7 m²	11.4
Circulation	2.4 m²	
Living/Kitchen	25.3 m²	23
Storage	4.1 m ²	3
Gross Area	50 m ²	45

Apartment Type A.1.1



For balcony types refer to the GA

Plans and Schedule of Areas

A.2.0 - 1B2P		
Actual Area (m2)	Required Area	
4.2 m ²		
11.4 m²	11.4	
3.4 m²		
26.2 m²	23	
3.8 m ²	3	
51 m²	45	
	Actual Area (m2) 4.2 m² 11.4 m² 3.4 m² 26.2 m² 3.8 m²	

Apartment Type A.2.0

Notes & Key

DIMENSIONS NOT TO BE SCALED FROM THIS DRAWING.
CONTRACTORS TO NOTIFY ARCHITECTS OF SITE
VARIATIONS AFFECTING INFORMATION ON THIS DRAWING.
THIS DRAWING IS COPYRIGHT OF GLENN HOWELLS ARCHITECTS.

Please note information relating to the existing elements within this site should be treated as indicative and must be confirmed through accurate site measurement before being relayed upon.

This drawing has been produced without the use of a measured survey. Glenn Howells Architects cannot guarantee the accuracy of the information generated regarding its relationship to the site or surrounding area. The information contained within this drawing should be treated as indicative.

Glenn Howells Architects take no responsibility for the location of legal boundaries indicated on this drawing and advise a separate drawing be completed by a specialist Surveyor to establish exact

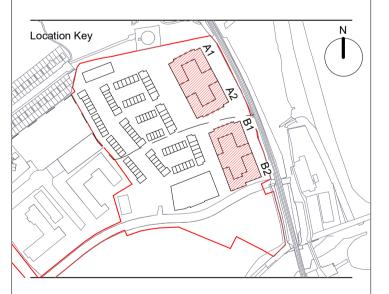
O.S Data from sheet number

1:1000: 3568-03 1:1000: 3568-04 1:1000: 3568-08 1:1000: 3568-09

1:1000: 3568-13 1:1000: 3568-14

Ordnance Survey Licence Number CYSL50286263 © Ordnance Survey Ireland/Government of Ireland All levels are given in metres and are referred to O.S. Datum Malin Head Co. Donegal (1970 Adjustment) Centre Point Coordinates X,Y= 726576,719356

12/09/22 P01 MP Planning Issue



PLANNING ISSUE

Project	GHA I
Coastal Quarter SHD 2	224

Shankill Property Investments Limited

1 Bed Typical Apartments (Sheet 1 of 3)

BRA-GHA-ZZ-ZZ-DR-A-05510

Glenn Howells Architects

12/09/22

321 Bradford St, Birmingham, B5 6ET T. +44 (0)121 666 7640 E. mail@glennhowells.co.uk